

A SERIES

GPS Chartplotters

RC 400	
RC 435	
RC 435i	



GPS Chartple

ASERIES

Daylight Viewable Color Display

RC400 Portable GPS Chartplotter

The RC400 packs big navigation features into a compact and portable GPS that harness's the power of Navionics Gold cartography for paper chart like clarity, and fast screen updates. Both fixed mount and portable, the RC400 comes standard with a mounting bracket and cables for 12-volt power and NMEA 0183 interfacing. The battery compartment holds 4 AA rechargeable Nickel metal hydride (NiMH) batteries and also accepts alkaline batteries for added convenience.

	3.5" Daylight viewable transflective color LCD
	Submersible to IPX7 Standard: Submersible to 1 meter for at least 30min.
	12 Channel Satellite Differential GPS with WAAS
	Built in world map and Navionics Gold chart support on compact flash cards
	Unlimited waypoint, route and track storage using compact flash cards
	Raymarine SmartRoute [™] automatically builds routes and waypoints from previous tracks
	Autozoom Mode intelligently maintains your vessel and your waypoint on the best chart scale while underway
-	Screen Amplifier automatically offsets your vessel position for maximum "look ahead" on the chart display
-	Chart rotation modes: North Up; Course Up and Head Up
- 1	Accepts 4 AA NiMH rechargeable (included) or alkaline batteries for handheld operation

Supplied with Cradle/Charger and NMEA/Power cable

About Navionics Gold Charts

Submersible



- · Familiar appearance of a paper charts
- A clear uncluttered chart display on every range scale
- Shaded Depth Contours
- · Real-world shapes and colors of buoys and navaids.
- Spot Soundings
- Tides and Currents
- Port Plans and Port Service Guides



)tters




RC435


RC435i

"CURRENT"			
.,	OLLHEAD"		
BRG 313° T RNG 3.76 nm			
506 5.0 Kts	TTG 0:45		
XTE 0.02mm	ETA 3:03 13/		
STEER	STARBOARD		
-			

Essential navigation data is clearly displayed in one of three information pages.



BDI (Bearing Distance Indicator) combines digital and graphic "steer to waypoint" information on a full screen display



Full screen CDI (Course Deviation Indicator) graphics guide you to your waypoint.



The RC435 and 435i are full-featured compact chartplotters designed for fast performance and uncomplicated navigation. Featuring high-resolution color displays, professional quality vector cartography, and "point and shoot" navigation RC435 is the clear and simple choice for advanced electronic charting. This compact charting powerhouse is available in two versions, the RC435 with external antenna or the easy-to-install RC435i with a built in antenna.

B	old 5.7" Daylight Viewable color display
P	aper like color chart display using Navionics Gold Chart cartography
	Compact Flash support for cartography and unlimited waypoint, oute and track storage
	aymarine SmartRoute™ automatically builds routes and waypoints rom previous tracks
	Autozoom Mode intelligently maintains your vessel and your waypoint on the best chart scale while underway
	creen Amplifier automatically offsets your vessel position for maximum look ahead" on the chart display
	tandard 12 channel Satellite Differential GPS receiver for extreme ccuracy using WAAS
	Rugged waterproof (CFR46 standard) display and Raymarine reliability acked by a two-year limited warranty

A SERIES

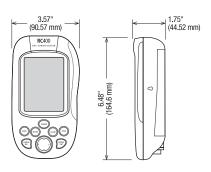


Submersible





Display Size and Type	3.5" Advanced Transflective TFT Color LCD
Dimensions	(H x W x D) 6.48" x 3.57" x 1.75"
	(164.6mm x 90.6mm x 44.5mm)
Weight	15.2 oz (431g), including batteries
Operating Temp Range	-10 deg C to 50 deg C
Storage Temp Range	-20 deg C to 70 deg C
Humidity	up to 95% RH
Controls	7 defined keys and trackpad
Interface	NMEA 0183 - receive and transmit,
	waypoint upload and download
Cartography	Navionics Gold Charts on compact flash
Chartplotter Specificatio	ns
Waypoints	500
Waypoint Names	8 character
Routes	20 routes with up to 50 waypoints each
Route Names 8 character	
Alarms	Arrival / XTE / Anchor / No Fix
	Tides/Current Predictions Via chart
	Sunrise/Sunset Predictions Via chart
External Memory	Store Waypoints / Routes / Tracks on
	Compact Flash cards up to 128MB
GPS Specifications	
Signal Acquisition	12-channel parallel (C / A Code)
Satellite Differential Type	WAAS / EGNOS / MSAS ready
Differential Acquisition:	Automatic
Position Accuracy (RMS)	< 15 m
Position Accuracy (SD GPS)	< 5 m



RC435/RC435i Specifications

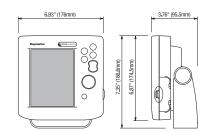
(from cold start)

Typically < 3 min, 4 minutes max

Time to First Fix

RC400 Specifications

Display type	5.7" 1/4 VGA 16 Color TFT Display
Nominal Voltage	10-18 Volts
Power Consumption	10 Watts (backlights on full)
Interface	NMEA 0183 output (GGA, GLL, RMC, VTG, GSA,
	GSV, ECXTE, ECBWR, ECRMB, ECAPB)
Cartography	Navionics Gold Chart
Chartplotter Specification	IS
Waypoints	500
Waypoint Names	8 character
Routes	20 routes with up to 50 waypoints each
Route Names	8 character
Alarms	Arrival / XTE / Anchor / Fix
Tides/Current Predictions	Via chart
Sunrise/Sunset Predictions	Via chart
GPS Specifications	
Signal Acquisition	12-channel parallel (C / A Code)
Antenna	RC435i: Internal passive
	RC435: External passive with 10m cable
Satellite Differential Type	WAAS / EGNOS / MSAS ready
Differential Acquisition	Automatic
Position Accuracy (RMS)	< 15 m
Position Accuracy (SD GPS)	< 5 m
Time to First Fix (from cold start)	Typical < 2.5 min (< 40 sec)
Time to First Fix (after initial cold start)	Typically < 8 seconds



Raymarine

Raymarine Incorporated 22 Cotton Road, Unit D Nashua, NH 03063-4219 USA Tel: 603.881.5200 Fax: 603.864.4756

Raymarine Limited Robinson Way Anchorage Park Portsmouth Hampshire PO3 5TD England Tel: +44 (0)23 9269 3611 Fax: +44 (0)23 9269 4642

Raymarine develops and manufactures an extensive range of marine electronics. Please visit our website at www.raymarine.com to learn more about our complete line of radar, GPS, chartplotters, instruments, fishfinders, VHF radios, software and integrated systems.

Specifications subject to change without notice